## ROADTRIPPERS-Helps you plan your perfect road

## TRAVEL SMARTER WITH THESE RESOURCES:

It's a big country, with countless wonders to discover. Getting there is half the fun when you travel by RV. Before you hit the road, call GEICO at 1-877-434-2678 for a free insurance quote and to enroll in an Emergency Roadside Assistance Plan.

# GEICO. ROAD TRIP TIPS

#### **Worthern Arizona Road Trip**

it to the next level, book a cozy camping cabin for your stay! beautiful scenery and cooler weather too. If you want to take Plus, the higher elevation in Cottonwood means you'll enjoy a great home base where you can camp, hike, fish, and relax. plenty to see and do, Dead Horse Ranch State Park makes to visit five nearby parks. With access to the Verde River and Dead Horse Ranch State Park and then hit the road to northern Arizona, where you can set your pack down at If you want to stay cool during the hot summer, take a trip

tasty local restaurants or check out some of the galleries and eclectic mining town. Stay for dinner and dine at one of the State Historic Park and explore the history of this After you've settled in, take a 20-minute detour to Jerome

the rusted mountains of Sedona. destination where you can dip your toes in Oak Creek under Highway 89 to **Slide Rock State Park**, a fun and popular exploring the grounds, cool off by continuing 35 minutes up expansive rock formations and amazing hiking trails. After Park, a scenic destination with breathtaking views of the in the morning just 25 minutes east to Red Rock State After a restful night back at Dead Horse Ranch, head out

On your way back home from Dead Horse Ranch State Park,

out for wildlife. formation. Explore the Goodfellow Lodge and keep an eye world offers a comfortable hike to see this awesome natural is a must-see! The largest natural travertine bridge in the and fascinating historical architecture. Tonto Matural Bridge through Arizona in the late 1800s, with military memorabilia. Bridge State Park! Fort Verde offers an interesting walk Park and then another hour south on to Tonto Natural on Highway 260 to stop at Fort Verde State Historic why not take the scenic route? It's just 35 minutes southeast

ne State Historic Pai

Dead Horse Ranch State





Arizona's very first newspaper!

above the rest.

the Presidio in 1974, including the printing press that printed

Spanish Colonial times. See artifacts that were excavated at

are ready to host adventurers and memory makers. Then, The campgrounds are clean and spacious and the rental cabins

showcase birds, wildlife, and the amazing views in the park.

of bangiseb are clisit griving trails are designed to

scenery and numerous activities will inspire return trips and

crown jewel of southern Arizonal The diverse wildlife, beautiful Head further south to Patagonia Lake State Park, the

views both above and below ground help this park stand out

cabin to experience all that this park has to offer. Breathtaking

one of the full-service campsites or bunk up in a cozy camping

southern Arizona destination offers hikers and other outdoor

enthusiasts something extraordinary with each visit. Stay at

cave in the US'' Aside from the world-famous caverns, this

Kartchner Caverns State Park, home of the "best

this frontier town, the "good vs. evil," and the lives of past

State Historic Park. The dramatic power struggle of

Tombstone, the Earps, Doc Holliday, and the rough, tension-

are opportunities to engage the whole family. The story of

In a state with such varied and interesting history, there

preserved for visitors to Tombstone Courthouse

filled times often portrayed by Hollywood have been

From there, a quick 30-minute drive will get you to

inhabitants have been expertly curated here.

Park, a museum with incredible exhibits from the 1800s and

make one more stop at Tubac Presidio State Historic

#### Gouthern Arizona Road Trip

then head off to McFarland State Historic Park. Civil War. Pitch a tent or pull up in your RV and stay for a while, scouting parties met in the Battle of Picacho Pass during the from as far back as 1862, when Confederate and Union experience. This park also contains rich and interesting history sky, and classic Sonoran Desert views all around amplify the silhouetted against a backdrop of vibrant purple and pink sunsets in the Sonoran Desert. The prominent peak is often State Park to experience some of the most exquisite Start your southern Arizona adventure at Picacho Peak

> Scenic **Road Trips Through**

> > **STATE PARKS**

violent times experienced right on what is now park property. now provides a glimpse into memories of simpler yet often Ernest McFarland. The oldest standing courthouse in Arizona. vell-curated experience that focuses on the life and times of This park is less than an hour away from Picacho and offers a

early 1920s. whose homestead now showcases their lives as ranchers in the , Klimet verspite after a hike is to learn about the Kannally family, numerous trails and to interact (at a distance) with the wildlife. this park home, and visitors are encouraged to experience the Ilias slamina bna sbrid to notialion of birds and animals call Reark and experience 4,000 acres of this southern Arizona Next, set your sights to the high desert of Oracle State

opportunities are along the way, so take plenty of pics! or even desert bighorn sheep. Lookout vistas and photo If you're lucky, you may encounter coatimundis, some javelina, service destination, especially with its campground amenities. and local wildlife at **Catalina State Park** make this a fullbegan – welcome to the Catalinas! The expansive trail network A short 30-minute drive takes you almost back to where it all



# LEAVE NO TRACE

We encourage you to practice Leave No Trace when visiting your park or any outdoor trail or area. It is easy to do and allows others to enjoy the park, including animals that call it home.

### THE LEAVE NO TRACE PRINCIPLES ARE:


- Plan Ahead and Prepare
- Travel and Camp on Durable Surfaces
- Dispose of Waste Properly
- Leave What You Find
- Minimize Campfire Impacts
- Respect Wildlife
- Be Considerate of Other Visitors

To learn more, visit **LNT.org** 

leave no trace CENTER FOR OUTDOOR ETHICS

- spots and more (App)
- GASBUDDY-Searches for the best gas prices in your vicinity (App)
- SANIDUMPS.COM-Not sure where the closest dump station is? Not a worry anymore with this site! (Website)
- ALLSTAYS CAMPGROUND PLUS-With more than 28k camping destinations you'll always have a place to park your RV (App)
- FIELD TRIP-Notifies your phone when you're near an interesting location (App)
- LOCALEATS-Finds the best independently-owned restaurants across the U.S. (App)
- SAGO MINI ROAD TRIP-Allows your little one to take their own virtual road trip (App)
- STACK THE STATES-A fun geography game about the 50 states (App)

Get a GEICO quote for your RV and, in just 15 minutes, you'll know how much you could save.



Limitations apply. See geico.com for more details. GEICO & affiliates. Washington, DC 20076 © 2020 GEICO 20\_206641

Thanks to the generous donation from Geico®, no taxpayer dollars ised in the printing of this brochure. For sponsorship opportunities 626-229-9991 or email info@goodsolutionsgroup.com







#### **Colorado River Road Trip**

When you're looking for a weekend destination or making adventure stops along a road trip, the Colorado River on Arizona's western border is a great place to detour! These amazing parks are all within an hour of each other, and each offers camping, boating, hiking and more...Right on the river! The parks are accessible right from I-95!

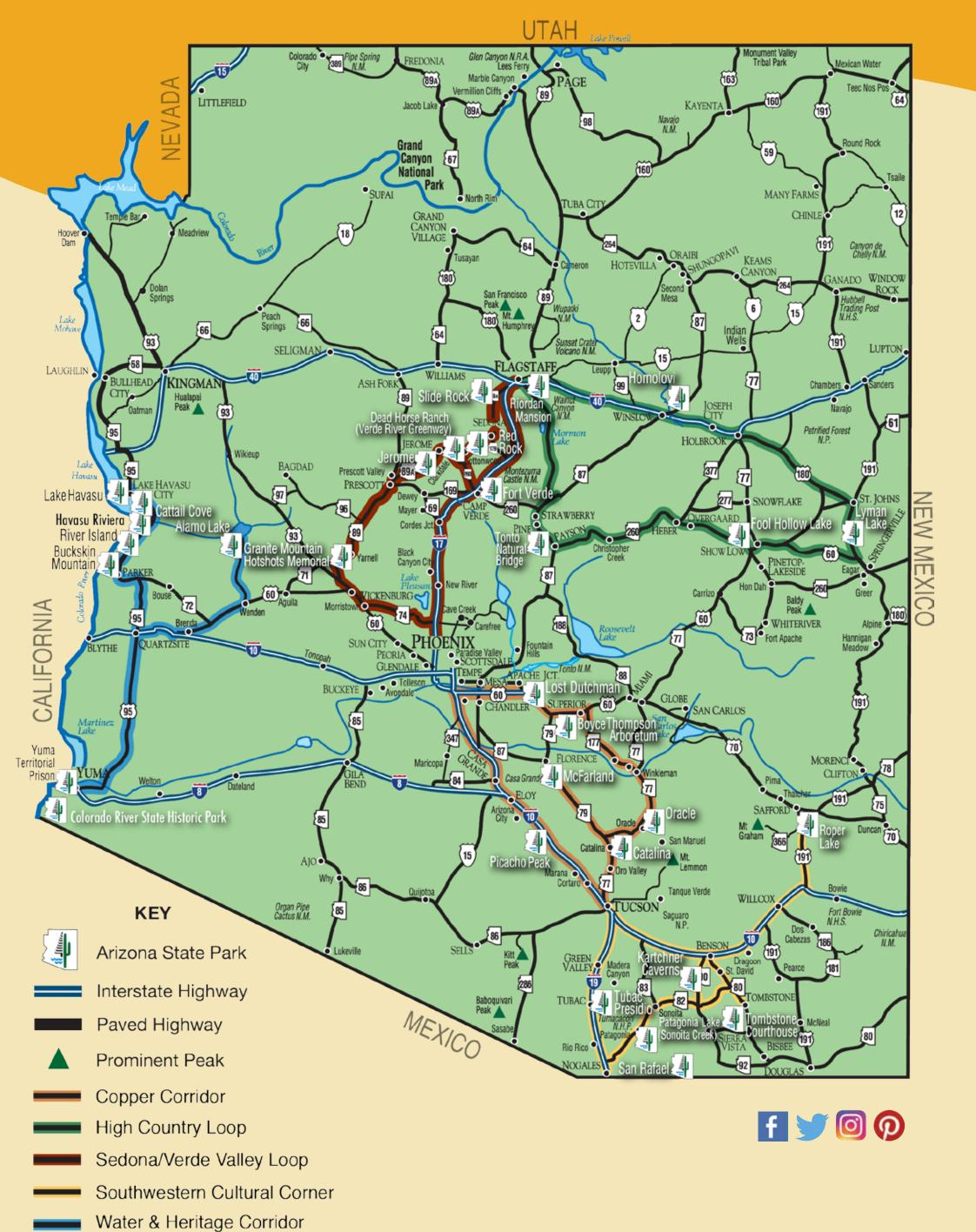
Start at **Lake Havasu State Park**, a popular destination with awesome fishing, boating, camping, and trails, and your first stop at the north end of the river. Stroll along the water's edge for incredible views of the distant mountain ranges, spend your days catching bass out on the lake, and enjoy the spoils of your day while relaxing on the beach.

Take a quick 25-minute drive south on I-95 to **Cattail Cove State Park**, Lake Havasu's smaller counterpart. Fishing, boating, and camping are all available at Cattail Cove, and you can explore the awesome trails to catch sight of some wildlife. The park's expanded trail system winds through the outer reaches of the park, on moderate to difficult trails. Relax by the water on a comfortable white sand beach and experience the simplicity of a nice day and a beautiful view. There's even a beach just for your dog!




When you're ready for your next adventure, head over to **Buckskin Mountain State Park**. This park features gorgeous views and awesome trails, all just 18 minutes away from Cattail Cove! The trails connect to create different challenges for you. Take a leisurely stroll along the river or hike to the overlook and see Arizona and California stretched out on either side, or turn off this path to see the abandoned mines. There are so many incredible things to discover, even visitors for the day will want to park their RV or set up camp to spend more time fishing, hiking, or boating along the

# ARIZONA ROAD TRIPS MAP



amazing shoreline.

Just one mile away is **River Island State Park**, a lowprofile park that exists at a slower pace. Make your campsite at River Island and head up to Buckskin for a more extensive trail system, or keep it laid back with fishing and boating at River Island. Dogs are welcome for both tent and RV camping, plus there's a fenced dog run so your pup can explore offleash. Beachfront campsites are great for scenic views and easy access to the water for all your day's activities!



Map not to scale

